

Get a 30 day Free Trial



Professional Cloud-based Dispatch, Fleet and Workforce Management Solution With Benefits You Can Count On

- Easy Dispatching and Fleet Tracking Solution
- Integrated Google Maps GPS/ AVL with bonus features
- Fast Deployment with no need for servers or additional hardware
- Ready for integration with MOTOTRBO systems and GPRS devices

www.safemobile.com



SafeNet™ is SafeMobile's affordable, entirely web-based, solution to all fleet management needs. From anywhere in the world with an internet connected PC, fleet managers are able to effectively monitor their MOTOTRBO® or GPRS enabled workforce.

When used in conjunction with your radio network, SafeNet™ provides you with invaluable tools to maximize efficiency, achieve seamless communication and analyze critical data via key reports to get more from your communication systems.



Integrate

Simultaneous communication with multiple platforms all from one PC or tablet



Navigate

Live, worldwide Google mapping interface with street view



Plan

Optimize driving times and routes by monitoring unit's speed, heading and patterns



Report

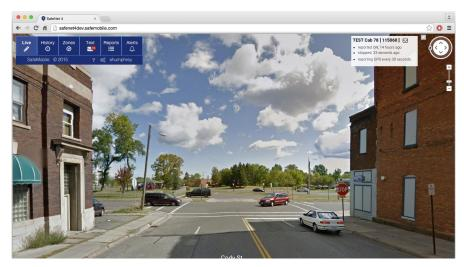
Analyze report data to pinpoint cost saving opportunities



Dispatch

Real-time data from your radio fleet to localize units and reduce response times

So Many Features in One Fully Integrated Package



- Real-time GPS/ AVL location information with history
- Alerts and Geo-fences
- ♦ Unit status on/ off
- Polling or immediate location reporting
- Emergency notifications

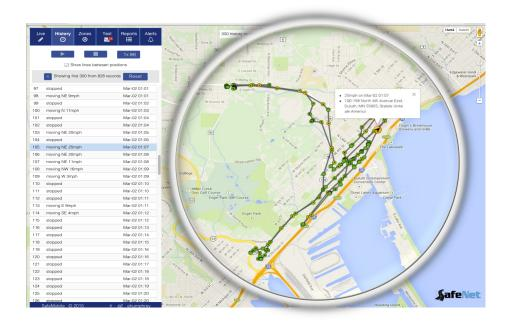
- ◆ Text Messaging
- Time-stamped speed and heading information
- E-mail gateway with user-friendly inbox/ outbox
- Intuitive location-based, exportable daily data reports





Hassle-Free Integration


Use our easy-to-implement interface to get connected with your MOTOTRBO® radios or GPRS tracking systems. You can make job creation, dispatching or asset monitoring fully managed by your existing system with no need to purchase additional desk-top applications and hardware or servers to maintain.



Tracking and Monitoring

SafeNet™ provides access to the real-time information you need to make critical decisions. Your data is collected and stored on a secure server and is available anytime, from any internet connected computer or tablet. Fleet Managers can now manage and monitor their mobile assets and personnel from anywhere in the world!

safemøkile | \$afeNet



Navigation

A live, worldwide Google mapping interface provides real-time GPS status for all units including speed and heading. Zones and perimeters can be set to alarm when entered and exited. Unit histories are recorded and can be played back with street view.

www.safemobile.com





Dispatching

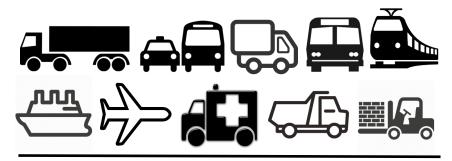
A fast and robust messaging engine allows you send and receive messages at a glance, right from the map display to one unit, a group or all units at once. Display all incoming and send instant messages to the field for unit status, work details, routes, delays, customer requests and alarms.

7



Industries

SafeNet™ is an entirely web-based via the Cloud and works perfectly in any mobile workforce environment. There is no hardware configuration or maintenance required, ever. Just log in to the secure, encrypted URL! The benefits of the SafeNet™ features will instantly provide an increase to your productivity and reduce overhead costs for your company, no matter what industry you are in, that will far outweigh the nominal monthly fee to access the solution.



Public Safety, Government, Transportation, Local Distribution, Utilities, Repair Services, Livery, Industrial, Mining, Parcel & Food Delivery, Security Services, Education, Hospitality, Healthcare and many more.

www.safemobile.com



First

Contact SafeMobile today to register for your new account.



Second

Log In to the Management Tool and load in your radios.



Third

Start monitoring your workforce immediately. It's that simple.



Send an email to:

Sales@safemobile.com



A World of Wireless Applications